Motion to Approve Zoning Map Amendment F-1597 and Statement of Consistency with Comprehensive Plan

I move that Zoning Map Amendment F-1597, including site plan and special use district, be **approved** on the basis of the following:

The proposed special use zoning map amendment, as petitioned by E.M. Leight Heirs, to rezone a 97.01-acre piece of property from AG to RS40-S (Residential Building, Single Family, and Planned Residential Development) is consistent with the recommendations of the Legacy Comprehensive Plan and reasonable or in the public interest because

- 1. The subject property is an undeveloped, heavily wooded tract adjacent to Belews Lake, straddling the Forsyth County/Guilford County border, and the subject property is surrounded by property zoned AG;
- 2. The proposed RS40-S zoning is intended to accommodate large-lot, single-family houses in areas without access to sewer, and several large-lot residential subdivisions in the immediate vicinity of Belews Lake have similar zoning;
- 3. The proposed use and site plan feature the construction of 109 largelot single-family houses, of which 76 are fully located in Forsyth County, with a density of approximately 0.78 houses per acre, which would be a consistent use to nearby residential neighborhoods;
- 4. The subject property would not have access to sewer, but would have access to public water from the Town of Stokesdale; and
- 5. The subject property is located in GMA 5, which is suitable for RS40-S zoning.

Second:

Vote:

FORSYTH COUNTY BRIEFING DRAFT **BOARD OF COMMISSIONERS**

MEETING DATE: December 3, 2020 AGENDA ITEM NUMBER: 2A-2D

SUBJECT:

- A. Public Hearing on Zoning Petition of E.M. Leight Heirs from AG to RS40-S (Residential Building, Single Family and Planned Residential Development): Property is Located on the East Side of Belews Lake and North of Van Hoy Road (Zoning Docket F-1597)
- **B**. Ordinance Amending the Unified Development Ordinances and Official Zoning Map of the County of Forsyth, North Carolina
- C. **Approval of Special Use District Permit**
- D. **Approval of Site Plan**

COUNTY MANAGER'S RECOMMENDATION OR COMMENTS:

SUMMARY OF INFORMATION:-

See attached staff report.

After consideration, the Planning Board recommended approval of the rezoning petition.

ATTACHMENTS:- X YES ____NO

SIGNATURE: _____

DATE: _____

County Manager

COUNTY ORDINANCE - SPECIAL USE

Zoning Petition of E.M. Leight Heirs, Docket F-1597

AN ORDINANCE AMENDING THE FORSYTH COUNTY ZONING ORDINANCE AND THE OFFICIAL ZONING MAP OF THE COUNTY OF FORSYTH, NORTH CAROLINA

BE IT ORDAINED by the Board of County Commissioners of the County of Forsyth as follows:

<u>Section 1</u>. The Zoning Ordinance of the *Unified Development Ordinances* of the County of Forsyth, North Carolina, and the Official Zoning Map of the County of Forsyth, North Carolina, are hereby amended by changing from <u>AG</u> to <u>RS40-S</u> (<u>Residential Building, Single Family and Planned Residential Development</u>) the zoning classification of the following described property:

Tract A:

Beginning at a point on the northwest corner of Lot 8, Bentridge Forest, PIN #6899-48-1722, as recorded in Plat Book 172, page 27 in the Guilford County Registry. Said point having a NCGS NAD 83 coordinates of N=898,828.0077 and E=1,693,889.8391. Thence from said point of beginning and along the northern line of Vivian Fagg heirs, PIN #6899-27-8481, as recorded in deed book 618, page 406 in the Forsyth County Registry, N87º49'55"W, 425.83 feet to a point on the northeast corner of Bill F. Norman property, PIN #6899-38-2288, as recorded in deed book 3048, page 3429; Thence with said Norman property, N87º49'55"W, 584.69 feet to a point on the northeast corner of Christine E. Ryals property, PIN #6899-28-7332, as recorded in deed book 2372, page 1465; Thence with said Ryals property, N87º49'55"W, 535.54 feet to a point on the northeastern corner of Douglas C. Murray property, PIN #6899-28-2798, as recorded in deed book 2492, page 1177; Thence with said Murray property, N87º49'55"W, 41.88 feet to the southeast corner of Duke Power Company, PIN #6990-32-1050, as recorded in deed book 1006, page 170; Thence with the lines of Duke Power Company, following the edge of Belews Lake, the following courses and distances: N18º42'57"W, 65.45 feet; Thence N41º11'43"E, 56.59 feet; Thence N49º35'10"E, 84.41 feet; Thence N04º12'58"W, 93.95 feet; Thence N09º09'54"E, 104.18 feet; Thence S85º39'20"E, 102.06 feet; Thence N88º56'02"E, 130.64 feet; Thence S73º48'50"E, 74.65 feet; Thence N21º23'01"W, 64.29 feet; Thence N08º45'22"E, 53.11 feet; Thence S85º16'59"W, 74.39 feet; Thence N82º42'39"W, 82.55 feet; Thence N34º36'36"W, 97.62 feet; Thence S84º36'19"E, 61.89 feet; Thence N63º02'34"E, 132.30 feet; Thence S88º37'42"W, 102.71 feet; Thence S89º20'47"W, 92.41 feet; Thence N26º49'15"W, 94.66 feet; Thence N17º20'03"W, 208.58 feet; Thence N78º10'04"E, 135.58 feet; Thence N01º11'04"E, 46.84 feet; Thence N31º23'02"W, 161.79 feet; N12º34'56"E, 145.28 feet; Thence N45º05'23"E, 83.06 feet; Thence N14º05'04"E, 76.35 feet; Thence N30º53'38"E, 132.24 feet; Thence N31º32'53"E, 151.56 feet; Thence N18º03'50"W, 68.53 feet; thence N17º21'13"E, 93.81 feet; Thence N81º01'14"W, 63.25 feet; Thence N54º19'24"W, 104.25 feet; Thence

N44º21'46"W, 117.99 feet; Thence N19º51'44"E, 114.17 feet; Thence N39º01'54"E, 137.61 feet; Thence N48º21'08"E, 142.69 feet; Thence N21º28'58"E, 167.10 feet; Thence N38º04'12"E, 107.73 feet; Thence N57º33'28"E, 85.39 feet; Thence S87º44'09"E, 163.54 feet; Thence S75º18'14"E, 170.03 feet; Thence S71º26'46"E, 158.35 feet; Thence S58º25'02"E, 139.94 feet; Thence S13º17'41"W, 253.86 feet; Thence S00º52'20"E, 136.08 feet; Thence S63º16'42"W, 67.60 feet; Thence S89º19'32"E, 67.41 feet; Thence S52º17'33"E, 72.12 feet; Thence S13º30'00"E, 98.87 feet; Thence S04º13'30"W, 90.07 feet; Thence S28º07'38"E, 72.58 feet; Thence S63º22'51"E, 77.46 feet; Thence S31º54'33"E, 42.33 feet; Thence S24"59'21"E, 153.74 feet; Thence S26º19'06"E, 146.10 feet; Thence S03º21'48"E, 94.09 feet, Thence S82º19'16"E, 74.57 feet; Thence S30º32'45"E, 102.27 feet to a point; Thence S28º06'55"E, 59.31 feet to a point in the approximate Forsyth County and Guilford County lines; Thence with said county line; S02º08'05"W, 1214.06 feet to a point in the northern line of the aforementioned Lot 8, Bentridge Forest; Thence with the northern line of Lot 8, N88º08'55"W, 311.97 feet to the point and place of beginning.

Containing 78.36± acres and being the southwestern portion of the property recorded in Deed Book 3175, page 1141 in the Forsyth County Registry, and also being the southwestern portion of the property known as Forsyth County Parcel Identification Number 6990-30-1268.

Tract B:

Beginning at a point on the Forsyth County and Guilford County line in the line of Duke Power Company, PIN #6990-32-1050, as recorded in Deed Book 1006, page 170 in the Forsyth county Registry. Said point having a NCGS NAD 83 coordinates of N=902,405.82 and E=1,694,355.97. Said point being located N42º56'27"W, 473.69 feet from the northwest corner of Duke Power Company, Guilford County PIN #6990-51- 3605, as recorded in Deed Book 2497, page 688 in the Guilford County Registry. Said point also being located S61º03'46"W, 392.23 feet from the northwest corner of Duke Power Company, Guilford County PIN #6990-51-32185, as recorded in Deed Book 2497, page 688 in the Guilford County Registry. Thence from said point of beginning and with the Forsyth County and Guilford County line, S02º08'05"W, 2,265.84 feet to a point in aforesaid Duke Power line. Thence with the aforementioned Duke Power Company property, following the edge of Belews Lake, the following courses and distances: N13º56'13"W, 177.92 feet; N38º53'43"W, 80.49 feet; S83º45'34"W, 138.23 feet; Thence N81º32'57"W, 139.16 feet; Thence N37º29'26"W, 135.45 feet; Thence N25º49'53"W, 87.53 feet; Thence N02º56'02"E, 167.91 feet; Thence N19º20'40"W, 115.00 feet; Thence N48º13'46"E, 116.89 feet; Thence S88º46'44"E, 168.88 feet; Thence N76º20'48"E, 80.16 feet; Thence N65º57'53"E, 120.71 feet; Thence S88º27'33"W, 181.48 feet; Thence N56º27'37"W, 126.07 feet; Thence N52º10'09W, 95.70 feet; Thence N06º54'47"E, 116.42 feet; Thence N59º20'05"E, 77.06 feet; Thence N67º54'37"W, 68.29 feet; Thence N45º30'18"E, 77.01 feet; Thence S74º15'14"W, 79.16 feet; Thence S89º36'23"W, 151.05 feet; Thence N17º13'21"W, 130.74 feet; Thence N31º47'56"E, 146.68 feet; Thence N86º46'27"E, 96.81 feet; Thence N17º20'06"W, 168.97 feet; Thence N57º39'55"E, 138.88 feet; Thence S75º05'14"E, 113.47 feet; Thence S45º19'40"E, 51.98 feet; Thence N15º28'21"W, 57.88 feet; Thence N05º39'13"E, 106.67 feet; Thence N41º12'12"E, 112.12 feet; Thence N39º02'03"E, 151.61 feet; Thence N60º23'49"E, 81.23 feet; Thence N87º40'38"E, 55.30 feet; Thence N54º02'32"W, 40.39 feet; Thence N04º37'08"E, 128.35 feet; Thence N26º48'26"E, 97.87 feet; Thence N49º36'17"E, 20.00 feet to the point and place of beginning.

Containing 18.65± acres and being the northwestern portion of the property recorded in Deed Book 3175, page 1141 in the Forsyth County Registry, and also being the northwestern portion of the property known as Forsyth County Parcel Identification Number 6990-30-1268.

Section 2. This Ordinance is adopted after approval of the site plan entitled Lakeside,

and identified as Attachment A of the Special Use District Permit issued by the Forsyth County

Board of Commissioners the _____ day of _____, 20____ to <u>E.M. Leight</u> <u>Heirs</u>.

<u>Section 3</u>. The Board of Commissioners hereby directs the issuance of a Special Use District Permit pursuant to the Zoning Ordinance of the *Unified Development Ordinances* for a development to be known as <u>Lakeside</u>. Said Special Use District Permit and site plan with associated documents are attached hereto and incorporated herein.

<u>Section 4</u>. This Ordinance shall be effective from and after its adoption.

COUNTY, SPECIAL USE DISTRICT PERMIT

SPECIAL USE DISTRICT PERMIT

Issued by the Forsyth County Board of Commissioners

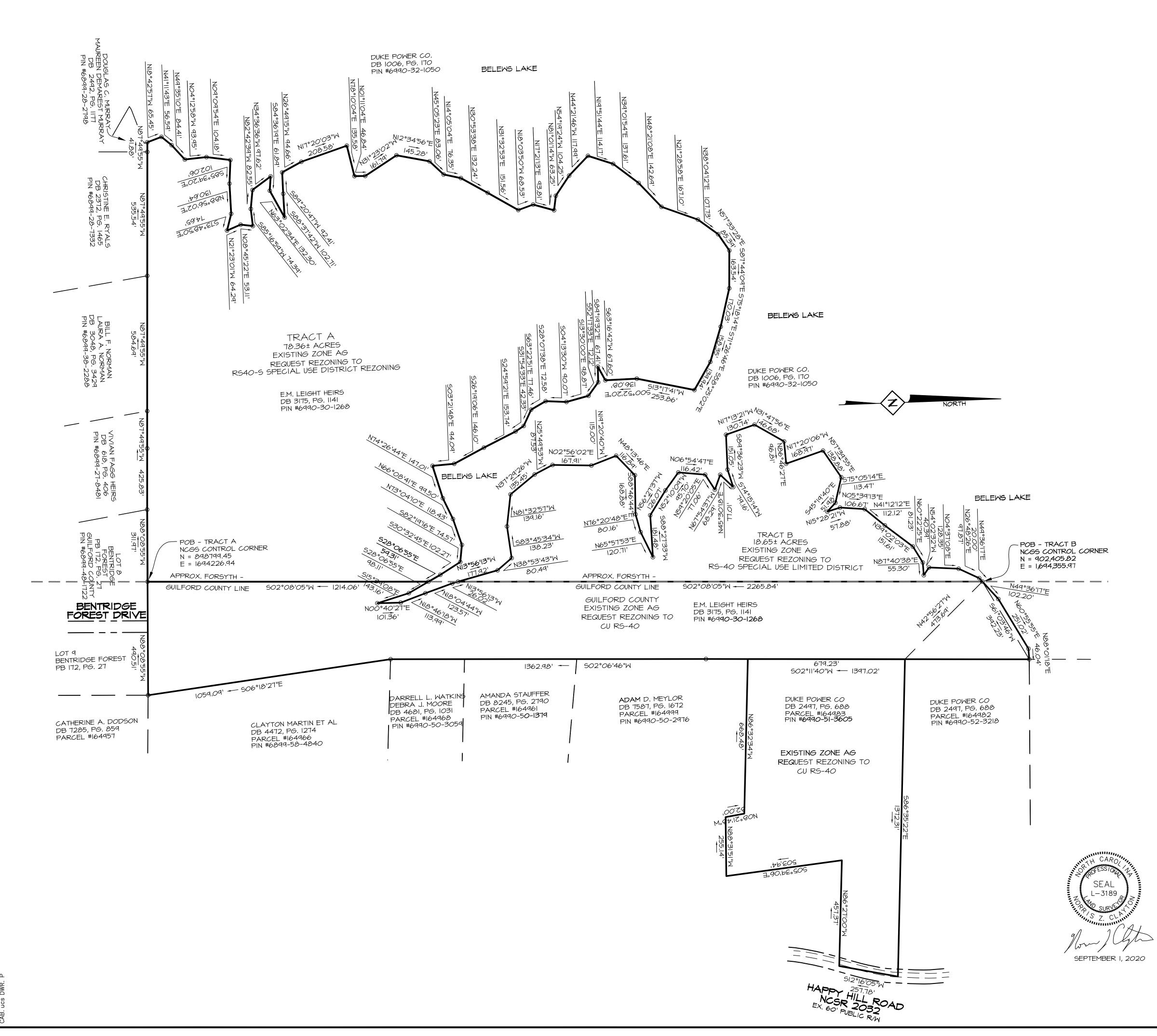
The Forsyth County Board of Commissioners issues a Special Use District Permit for the site shown on the site plan map included in this zoning petition of <u>E.M. Leight Heirs</u> (Zoning Docket <u>F-1597</u>). The site shall be developed in accordance with the plan approved by the Board and bearing the inscription: "Attachment A, Special Use District Permit for <u>RS40-S</u> (<u>Residential Building, Single Family and Planned Residential Development</u>), approved by the Forsyth County Board of Commissioners the _____ day of _____, 20 ____" and signed, provided the property is developed in accordance with requirements of the <u>RS40-S</u> zoning district of the Zoning Ordinance of the *Unified Development Ordinances* of the County Code, the Erosion Control Ordinance, and other applicable laws, and the following conditions be met:

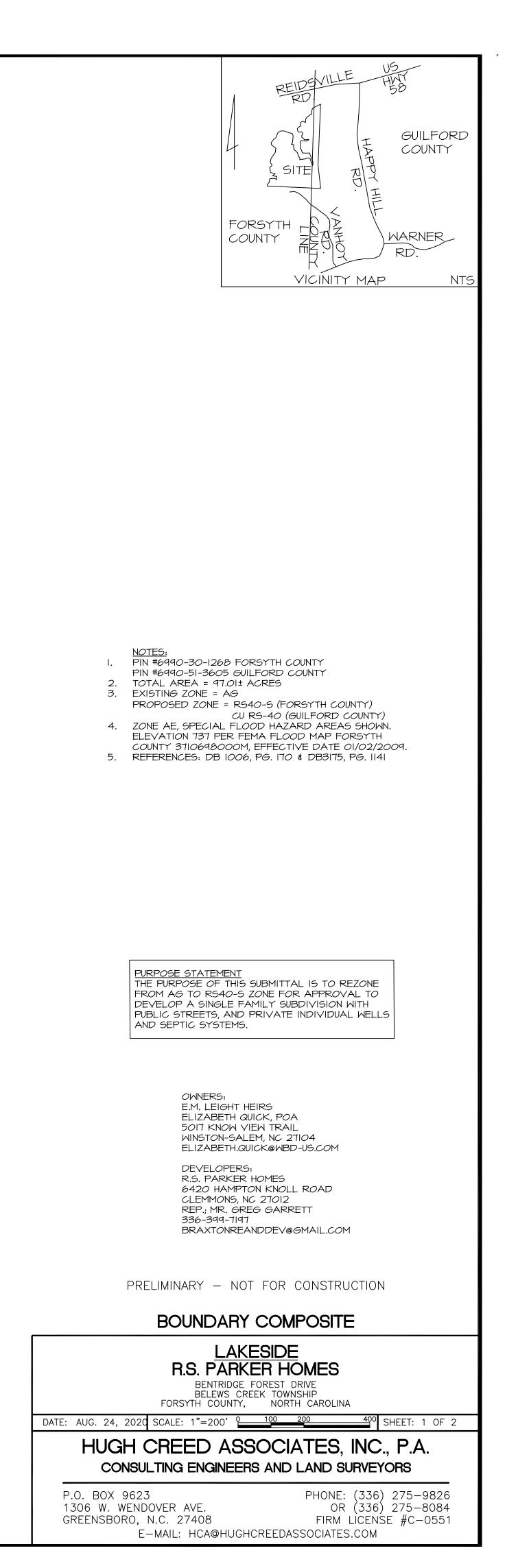
• **PRIOR TO THE ISSUANCE OF GRADING PERMITS:**

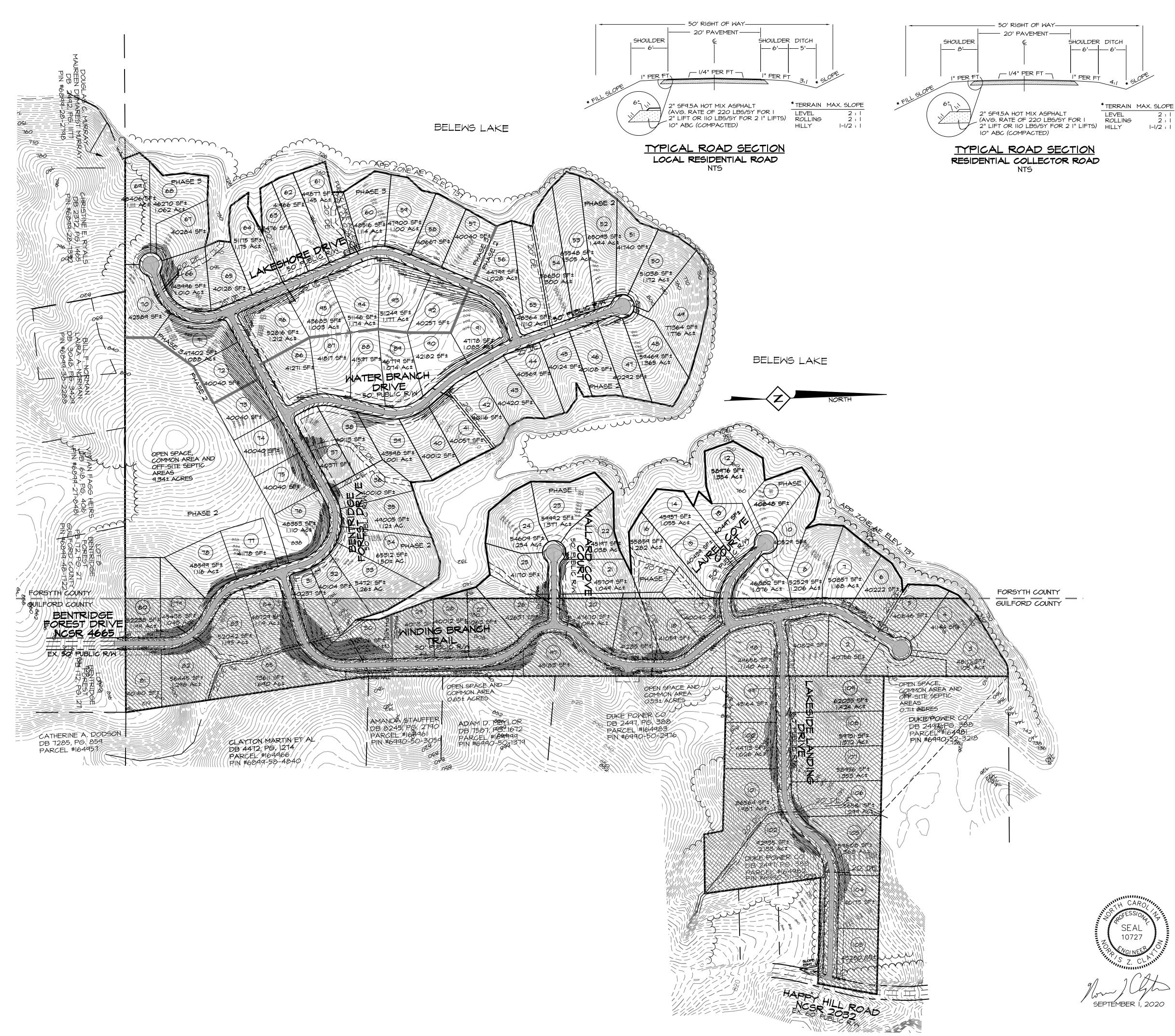
- a. Developer shall obtain relevant development approvals for the portion of the site located within Guilford County.
- b. Developer shall obtain all necessary permits (including those for stormwater management) from the North Carolina Department of Environmental Quality (NCDEQ) and/or the US Army Corp of Engineers.
- c. Developer shall obtain driveway permits from NCDOT for proposed access from Bentridge Forest Drive and Happy Hill Road, along with any necessary encroachment agreements for utility ties within the public right-of-way.

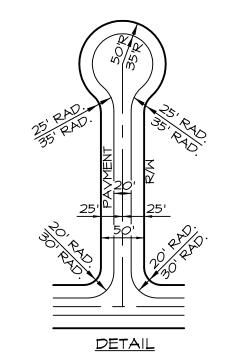
• **<u>PRIOR TO THE SIGNING OF PLATS</u>**:

- a. Developer shall complete all requirements of the NCDOT driveway permit.
- b. All NCDEQ requirements shall be completed.
- c. Developer shall obtain approval from the Forsyth County Department of Public Health for all proposed septic systems.

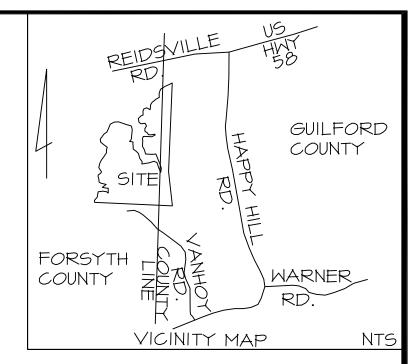








PROPOSED STREET DIMENSIONS WITH SYMMETRICAL CUL-DE-SAC NO SCALE



<u>LEGEND:</u> DE = PRIVATE DRAINAGE EASEMENT UE = PUBLIC UTILITY EASEMENT = STORM DRAIN PIPE (RCP)

MINIMUM SETBACK REQUIREMENTS:

FORSYTH COUNTY MINIMUM WIDTH = 100' FRONT YARD = 35' REAR YARD = 40'ONE SIDE YARD = 10' COMBINED SIDE YARD = 25' SIDE STREET = 20'

<u>GUILFORD COUNTY</u> MINIMUM WIDTH = 150' FRONT YARD = 40' SIDE STREET YARD = 40' SIDE YARD = 15' REAR YARD = 30'

SITE NOTES:

- PIN #6990-30-1268 FORSYTH COUNTY
- PIN #6990-51-3605 GUILFORD COUNTY 2. TOTAL AREA = 97.01± ACRES
- AREA IN LOTS = 80.30± ACRES (82.8% OF TOTAL AREA) AREA IN STREETS = $7.09\pm$ ACRES
- AREA IN OPEN SPACE, COMMON AREA AND OFF-SITE SEPTIC SITES = 9.62± ACRES (9.9% OF TOTAL AREA)
- NUMBER OF PROPOSED SINGLE FAMILY LOTS = 75 3. (0.75 LOTS / ACRE)
- SITE IS IN THE BELEWS CREEK BELEWS LAKE WATER 4. SHED
- SITE IS IN THE ROANOKE RIVER BASIN. 5. LOTS TO BE SERVED BY PRIVATE INDIVIDUAL WELLS AND PRIVATE INDIVIDUAL SEPTIC SYSTEMS.
- 10375 LF STREETS TO BE PUBLIC NODOT STREETS 6. EXISTING ZONE = AG
- PROPOSED ZONE = RS40-S (FORSYTH COUNTY) ZONE AE, SPECIAL FLOOD HAZARD AREAS SHOWN. 8.
- ELEVATION 737 PER FEMA FLOOD MAP FORSYTH COUNTY 3710698000M, EFFECTIVE DATE 01/02/2009. REFERENCES: DB 1006, PG. 170 & DB 3175, PG. 1141 9.
- MINIMUM LOT SIZE = 40,000 SQ. FT. 10. THERE SHALL BE IO'X70' SITE TRIANGLES AT STOP
- CONDITIONS AT ALL INTERSECTIONS PER NCDOT. PROPOSED USES: RESIDENTIAL BUILDING, SINGLE 12.
- FAMILY, PLANNED RESIDENTIAL DEVELOPMENT.
- 13. STREET NAMES ARE PENDING SUBJECT TO APPROVAL.

<u>PURPOSE STATEMENT</u> THE PURPOSE OF THIS SUBMITTAL IS TO REZONE FROM AG TO RS40-S ZONE FOR APPROVAL TO DEVELOP A SINGLE FAMILY SUBDIVISION WITH PUBLIC STREETS, AND PRIVATE INDIVIDUAL WELLS AND SEPTIC SYSTEMS.

OWNERS:

E.M. LEIGHT HEIRS ELIZABETH QUICK, POA 5017 KNOW VIEW TRAIL WINSTON-SALEM, NC 27104 ELIZABETH.QUICK@WBD-US.COM

DEVELOPERS: R.S. PARKER HOMES 6420 HAMPTON KNOLL ROAD CLEMMONS, NC 27012 REP .: MR. GREG GARRETT 336-399-7197

BRAXTONREANDDEV@GMAIL.COM

PRELIMINARY - NOT FOR CONSTRUCTION





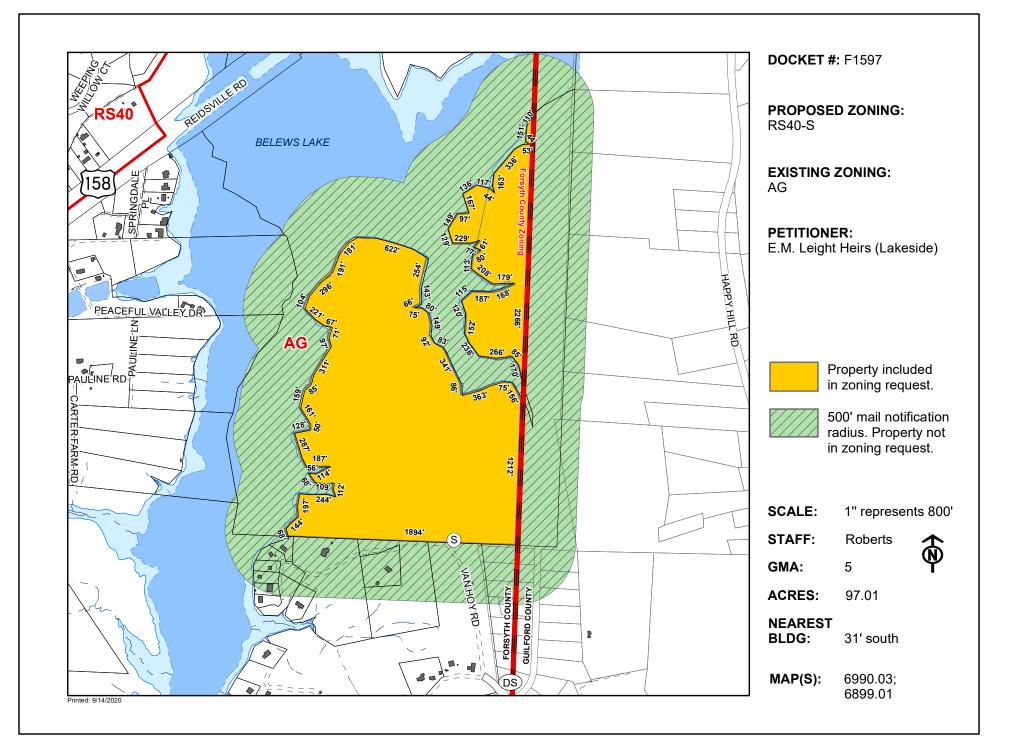
BELEWS CREEK TOWNSHIP FORSYTH COUNTY, NORTH CAROLINA DATE: AUG. 24, 2020 SCALE: 1"=200' 0 100 200

HUGH CREED ASSOCIATES, INC., P.A. CONSULTING ENGINEERS AND LAND SURVEYORS

P.O. BOX 9623 1306 W. WENDOVER AVE. GREENSBORO, N.C. 27408 E-MAIL: HCA@HUGHCREEDASSOCIATES.COM

PHONE: (336) 275-9826 OR (336) 275-8084 FIRM LÌCENSE #C-0551

400 SHEET: 2 OF 2





Bryce A. Stuart Municipal Building 100 E. First Street P.O. Box 2511 Winston-Salem, NC 27102 CityLink **311** (336.727.8000) Fax 336.748.3163 www.cityofws.org/planning October 28, 2020

Greg Garrett R.S. Parker Homes 6420 Hampton Knoll Road Clemmons, NC 27012

Re: Zoning Petition F-1597

Dear Petitioner:

The attached report of the Planning Board to the Forsyth County Board of Commissioners is sent to you at the request of the Commissioners. You will be notified by the Board of Commissioner's Office of the date on which the Commissioners will hear this petition.

Sincerely,

Aaron King Director of Planning and Development Services

 pc: Clerk to the Board of Commissioners, Forsyth County Government Center, 5th Floor, 201
 N. Chestnut Street, Winston-Salem, NC 27101
 Hugh Creed Associates, Inc., P.A., Attn: Norris Clayton, 1306 W. Wendover Avenue, Greensboro, NC 27408



City Council: Mayor Allen Joines; Denise D. Adams, Mayor Pro Tempore, North Ward; Dan Besse, Southwest Ward; Robert C. Clark, West Ward; John C. Larson, South Ward; Jeff MacIntosh, Northwest Ward; Morticia "Tee-Tee" Parmon, Northeast Ward; Annette Scippio, East Ward; James Taylor, Jr., Southeast Ward; City Manager: Lee D. Garrity

County Commissioners: David R. Plyler, Chairman; Don Martin, Vice Chair, Fleming El-Amin; Ted Kaplan; Richard V. Linville; Tonya McDaniel; Gloria D. Whisenhunt; Manager: Dudley Watts, Jr.

NOTICE OF PUBLIC HEARING BEFORE THE CITY-COUNTY PLANNING BOARD OF FORSYTH COUNTY AND WINSTON-SALEM, NORTH CAROLINA ON REZONING REQUESTS AND RELATED MATTERS

Notice is hereby given, in accordance with the requirement of applicable law, that the City-County Planning Board will hold a remote public hearing in accordance with State and local laws on Zoom, an interactive web-based program, at 4:30 P.M. on October 8, 2020on the following rezoning and related matters:

1. Zoning petition of E.M. Leight Heirs from AG to RS40-S (Residential Building, Single Familyand Planned Residential Development): property is located on the eastside of Belews Lake and north of Van Hoy Road; property consists of \pm 97.01 acres and is portions of PIN 6990-30-1268 as shown on the Forsyth County Tax Maps and on a site plan on file in the office of the City-County Planning Board (Zoning Docket F-1597).

NOTE: TIME LIMIT FOR SPEAKERS: Speakers in favor and speakers in opposition of rezoning requests or related public hearing matters shall be limited to twelve (12) minutes total speaking time for each side. All speakers should register prior to the meeting. Registration will begin at 4:00 P.M. You must inform the City-County Planning and Development Services staff if you would like to participate so they can add you to the virtual meeting.

The City of Winston-Salem does not discriminate on the basis of race, sex, color, age, national origin, religion or disability in its employment opportunities, programs, services or activities.

All requests for appropriate and necessary auxiliary aids and services must be made within a reasonable time prior to the hearing to the Office of Planning and Development Services at (336) 747-7040 or email at samuelhu@cityofws.org.

CITY-COUNTY PLANNING BOARD STAFF REPORT

	PETI	TION INFORMATION		
Docket	F-1597			
Staff	Gary Roberts, Jr., AICP			
Petitioner (s)	E.M. Leight Heirs			
Owner(s)	Same			
Subject Property	Portions of PIN 6990-30-1268			
Address	There is currently no address assignment for the subject property.			
Type of Request	Special Use rez	oning from AG to RS40-S		
Proposal	subject property <u>to</u> RS40-S (Resi Special Use). T	y from AG (Agricultural – 4 dential, Single-Family – 40 The petitioner is requesting I Building, Single Family a		
Neighborhood Contact/Meeting	A summary of t	he petitioner's neighborhoo	od outreach is attached.	
Zoning District Purpose Statement	detached dwelli and sewer servi detached reside capacities, or so This district is i protected water	ngs on large lots in areas w ces. The district is establish nces where environmental f oil characteristics necessitat ntended for application in C shed areas. This district ma opment in GMAs 2 and 3 de	accommodate single-family ithout access to public water led to promote single family features, public service e very limited development. GMAs 4 and 5 and appropriate y also be applicable to older, eveloped prior to the effective	
Rezoning	Is the proposal	Is the proposal consistent with the purpose statement(s) of the		
Consideration		requested zoning district(s)?		
from Section	This proposal is consistent with the purpose statement of the RS40			
3.2.15 A 13	district in that the site is located within GMA 5 and is not served with			
	public water or sewer.			
		AL SITE INFORMATIO		
Location			y Hill Road (Guilford County)	
Jurisdiction	Forsyth County			
Site Acreage	± 97.01acres			
Current Land Use	The site is currently undeveloped.			
Surrounding	Direction	Zoning District	Use	
Property Zoning	Direction North	ĀG	Use Belews Lake	
U		0		
Property Zoning	North	ĀG	Belews Lake	

Rezoning Consider	ation			-	-	-	fication/request n the vicinity?
from Sec 3.2.15 A			es. The proposed low-density, single-family residential use is generally mpatible with the uses permitted on the adjacent properties.				
Physical Characte		The site is heavily wooded with a mixture of deciduous and evergreen trees. The western edge of the site abuts Belews Lake, which includes some regulatory floodplain areas. The site also has a wide variation in topography, including some steep slope areas.					
Proximit Water an		indiv from howe Stok	Because public sewer is not available, this development would utilize individual septic systems. The site does not have access to public water from the Winston-Salem/Forsyth County Utilities Commission; however, it does have access to public water service from the Town of Stokesdale.				
Stormwa Drainage	;	Stor	The proposed streets are not required to have curb and gutter. Stormwater runoff would sheet flow into side ditches, with outflow into several drainage easements flowing to the edges of the site.				
Watersho Overlay		The	site is not lo	cated within a	water suppl	y watershed.	
Analysis General S Informat	of Site	This undeveloped site is located in the northeast corner of Forsyth County adjacent to Belews Lake. The proposed development straddles the Forsyth/Guilford County line, which creates unique circumstances for providing services.Public sewer service is not available.					
				NT ZONING	HISTORIE		mondation
Case	Reque	st	Decision & Date	b Direction from Site	Acreage	Staff	imendation CCPB
F-1591	AG to RS	40-S	Approved 3/19/2020	feet north	66.39	Approval	Approval
F-1306			Approved	$\pm 1,800$			
	AG to RS	40-S	6/12/2000		24.24	Approval	Approval
			6/12/2000		ATION IN	FORMATIC	
Street		ACC	6/12/2000	feet north RANSPORT Frontage		FORMATIC	
Bentridg	SITE	ACC Clas	6/12/2000 ESS AND T	feet north RANSPORT Frontage ± 50 feet in Guilford County	ATION IN Average Daily Trip	FORMATIC	DN ity at Level of
Bentridg Dr	SITE Name ge Forest	ACC Clas	6/12/2000 ESS AND T ssification	feet north RANSPORT Frontage ± 50 feet in Guilford	ATION IN Average Daily Trip Count	FORMATIC	DN ity at Level of ervice D
Bentridg Dr	SITE Name ge Forest ive Hill Road	ACC Clas Lo Lo	6/12/2000 ESS AND T ssification cal Street	feet north RANSPORT Frontage ± 50 feet in Guilford County ± 250 feet in Guilford County sccessed from H	ATION IN Average Daily Trip Count N/A	FORMATIC Capaci S	N ity at Level of ervice D N/A N/A

	Dran aged Zanin as DS40.5		
	<u>Proposed Zoning: RS40-S</u> ±76 homes* x 9.57 (single-family trip rate) = 727 trips per day		
	\pm / 0 homes ' x 9.57 (single-family trip fate) = 727 trips per day (* Approximate number of potential lots which could be fully within Forsyth County)		
Sidewalks	Sidewalks are not required because curb and gutter is not required.		
Connectivity	The proposed public street system complies with the required		
Connectivity	connectivity index.	in comples with the required	
Analysis of Site		wo streets within Guilford County All	
Access and	The site will be accessed from two streets within Guilford County. All proposed streets are public, and there are no practical opportunities for		
Transportation			
Information	stub streets. Sidewalks are not required. Staff does not anticipate any transportation-related issues associated with the request, which proposes		
	1	would be permissible under the current	
	zoning.		
SITE PLAN (LEARCODE REQUIREMENTS	
Units (by type)	76 single-family homes* on 97.		
and Density		ots which could be fully within Forsyth County)	
UDO ClearCode			
Sections Relevant	• Section 4.5.3: RS40 Distric	t	
to Subject	• Chapter 7: Subdivision Req	uirements	
Request			
Complies with Section 3.2.11	(A) Legacy 2030 policies:	Yes	
Secuon 5.2.11	(B) Environmental Ordinance	Yes	
	(C) Subdivision Regulations	Yes	
Analysis of Site	The proposed plan illustrates the	e street layout and lotting pattern for a	
Plan Compliance	conventional single-family subc	livision. The proposed use is allowed in	
with UDO	the existing and proposed zonin	g districts, and both districts have the	
ClearCode	same minimum lot size of 40,00	00 square feet. The relevant distinction	
Requirements	for this request pertains to minin	mum lot width (150 feet in AG and 100	
	feet in RS40).		
	NFORMITY TO PLANS AND	PLANNING ISSUES	
Legacy 2030			
Growth	Growth Management Area 5 – Rural Area		
Management			
Area			
Relevant		f undeveloped land into residential	
<i>Legacy 2030</i> Recommendations	-	Forsyth County's Rural Area by	
Recommentations	limiting the extension of public sewer into the area.Without public sewer, the Rural Area will be much more likely to		
	_	density residential uses in addition to	
	agricultural uses and woodl	•	
	•	t conserve open space and rural vistas.	
	 Encourage subdivisions that Do not rezone property to n 		
Relevant Area	* * *	aries of an area plan; however, it is	
Plan(s)		ral Area Study (2012 - not adopted)	
1 Ian(5)	prepared for the Forsyth County		
	prepared for the Porsyul County		

	ſ			
Area Plan		ver to the area and carefully evaluate the use of		
Recommendations	private package tr	eatment plants. d Residential Developments (PRDs) in areas that		
	• Encourage Planne are to be subdivide	1 , , ,		
		compatible design and landscaping of residential		
		inimize the impact of new developments on the		
		l and scenic character.		
Site Located				
Along Growth	The site is not located along a growth corridor.			
Corridor? Site Located				
within Activity	The site is not located within an activity center.			
Center?	The site is not located within an activity center.			
Addressing	The proposed street na	mes have been approved by MapForsyth.		
		vill be assigned at platting.		
Rezoning	0 0	tions substantially affected the area in the		
Consideration from Section	petition?			
3.2.15 A 13	No			
5.2.15 A 15	Is the requested action in conformance with <i>Legacy 2030</i> ?			
	Yes			
Analysis of		he an undeveloped tract from AG to RS40-S to		
Conformity to	accommodate a single-family subdivision. The site is adjacent to Belews			
Plans and		Forsyth/Guilford County line. Of the proposed		
Planning Issues	109 lots, approximately 88 are fully or partially within Forsyth County.			
	The site is located within the Rural Area (GMA 5). The surrounding			
		is a combination of large-lot residential and		
	L 1	undeveloped land. Several large-lot residential subdivisions in the		
	Belews Lake have similar zoning.			
		ST WITH RECOMMENDATION		
	ects of Proposal	Negative Aspects of Proposal		
The request is for few theoretically be appr	oved under the current			
AG zoning.	oved under the current			
Multiple RS40 zoned neighborhoods exist				
within this portion of Forsyth County.		The request would result in the conversion of a		
The request complies with the RS40		large, heavily wooded area in GMA 5 to a conventional single-family subdivision.		
district purpose statement and does not		conventional single-rainity subdivision.		
propose to extend pu				
Rural Area (GMA 5)	, a recommendation			
of <i>Legacy</i> .	d within a watar			
The site is not locate supply watershed.	u within a water			
suppry watershed.				

SITE-SPECIFIC RECOMMENDED CONDITIONS OF APPROVAL

The following conditions are proposed from interdepartmental review comments to meet established standards or to reduce negative off-site impacts:

• <u>PRIOR TO THE ISSUANCE OF GRADING PERMITS</u>:

- a. Developer shall obtain relevant development approvals for the portion of the site located within Guilford County.
- b. Developer shall obtain all necessary permits (including those for stormwater management) from the North Carolina Department of Environmental Quality (NCDEQ) and/or the US Army Corp of Engineers.
- c. Developer shall obtain driveway permitsfrom NCDOT for proposed access from Bentridge Forest Drive and Happy Hill Road, along with any necessary encroachment agreements for utility ties within Coldwater Road.
- d. Developer shall obtain approval from the Forsyth County Department of Public Health for all proposed septic systems.

• <u>PRIOR TO THE SIGNING OF PLATS</u>:

- a. Developer shall complete all requirements of the NCDOT driveway permit.
- b. All NCDEQ requirements shall be completed.

STAFF RECOMMENDATION: Approval

<u>NOTE</u>: These are **staff comments** only; the City-County Planning Board makes <u>final</u> recommendations on proposals, and <u>final action</u> is taken by the appropriate Elected Body, which may approve, deny, continue or request modification to any request. **THE APPLICANT OR REPRESENTATIVE IS STRONGLY ENCOURAGED TO ATTEND THE PUBLIC HEARINGS WHERE THE CASE WILL BE CONSIDERED BY THE PLANNING BOARD AND THE ELECTED BODY**.

CITY-COUNTY PLANNING BOARD PUBLIC HEARING MINUTES FOR F-1597 OCTOBER 8, 2020

Gary Roberts presented the staff report.

Jason Grubbs asked staff what the zoning is on the Guilford County side, and if there was a pending rezoning there as well.

Gary stated that it was currently zoned AG and would defer to the developer on any pending rezoning at this time.

George Bryan asked staff to provide more information about the plans for septic fields.

MelyndaDunigan asked staff to give more detail on the proposed lot lines in relation to how far they extended towards the lake.

Jack Steelman asked about school districts in the proposed neighborhood.

PUBLIC HEARING

FOR:

Greg Garrett, 6420 Hampton Knoll Road, Clemmons, NC 27012

- I am the developer for this project. I am also representing the E. M. Leight Estate. They have approached us about purchasing their property and felt the best use of the property was for residential development because of its extensive frontage on Belews Lake.
- There are 127 acres with 90-plus acres in Forsyth County. There are approximately 30 acres in the Oak Ridge jurisdiction and a deeded access easement through a Duke Energy parcel that adjoins Happy Hill Road. As of last week, the Oak Ridge Town Council approved our RS40 request for the Oak Ridge portion of this project. Stokesdale is requiring us to rezone the tract that the access easement runs through. That rezoning is in process.
- I have personally called every person adjoining the perimeter of the area and have spoken to almost all of them. I have also spent time driving the local roads and have been able to speak with residents that way. I feel it has been fairly well received. Once folks found out we were going to have public water, it alleviated their concern of wells running dry. There is a need for more infrastructure in this area. There is no high-speed internet on Happy Hill Road or Bentridge Forest Drive. Folks were very excited to hear that was coming.

- Home sites are consistent with other subdivisions in this area. Property values will be above average, particularly with the lots that adjoin the Duke Energy right-of-way. Lots do not go to the shore. The markers are very defined in what control Duke Energy has. Docks on the lake are prohibited. It is possible there could be a community dock, but that would require a lot of effort, and would go through a lot of process.
- We ask you to look at the plans presented and vote in favor of this project. Norris Clayton is available to answer any questions you may have as well.

Norris Clayton, 1306 West Wendover Avenue, Greensboro, NC 27408

• We are the design engineers for the site. We did a preliminary soil evaluation on the site. Most of the area will have perk sites on individual lots. For any off-site septic areas, each lot will have an individual pump and forced main that leads the septic to those areas.

AGAINST:

Dr. Art Taylor, 8731 Van Hoy Road, Kernersville, NC 27284

• I have 20 acres alongside Van Hoy Road, a portion in Forsyth County, and a portion in Guilford County. I have a little cowboy camp for kids called Little Hat Ranch. We do benefits and send money to children's hospitals, and my main concern (what I'm opposed to) is the connection between Brentwood and the proposed development, what the traffic will do to my camp, with horses and kids in the area. It would be good if they could not have this connection.

Christine Ryals, 8788 Van Hoy Road, Kernersville, NC 27284

• I have submitted some of my concerns earlier, which you should have in your file. One concern is the lot sizes. I knew we were requesting AG to Residential 40, but I thought there was an additional request to reduce the lot sizes from 150 feet to 100 feet, and that was something that I wanted the Board to reconsider. This is a rural area and rural means larger lot sizes. Even though some of the subdivisions that are being approved in other areas might have smaller ones, people move to a rural area because of the type of lifestyle it is, and cramming a lot of houses into a small space changes that. The additional traffic is huge for me. Most of the traffic looks like it's going to be coming from Forsyth County onto Guilford County. There are no lines on the roads. One of the suggestions was putting speed bumps in that might control some of the traffic. The two counties need to work together to see how they are going to get this done because the houses will be in Forsyth County, using Guilford County roads.

Maureen Murray, 8798 Van Hoy Road, Kernersville, NC 27284

• I have spoken with Mr. Garrett earlier today and had some questions answered. Our primary concern was whether similar restrictions would be applied along the lake edge by Duke Energy that applied to the rest of the homeowners like us. We are on the lakefront. We all have restrictions in terms of not clearcutting the property and leaving certain trees

that are above a certain diameter. Mr. Garrett says they have those same restrictions as well.

- We also were concerned about access and wanted to be sure that there was not going to be construction traffic coming down the private road. We also did not want to see the size of the lots reduced any further. We are pleased they are considering public water.
- I think if things stay as planned that I'm not actually speaking in opposition; we just didn't want it to change from what was being proposed.

George asked Ms. Murray if she knew what the general requirements were from Duke Energy in terms of trees. Ms. Murray stated that by her memory, in the realm of Duke Energy access lines, anything over a four-inch diameter - in terms of the tree trunk size - is not supposed to be cut down. That varies, depending on where your lot is and has to do with how far your lot can flood from the lake. There are also requirements, in terms of what you can and cannot do to the lake's edge, regarding whether you use stone, boarding, riprap, or other things.

With regard to Dr. Taylor's comment about traffic coming through a single access point, George asked him if he saw any other options for the developer. Dr. Taylor stated that he was opposed to the access into the Brentwood area that connects with Van Hoy Road, but if the rezoning passes, he would like to see some speed breakers put up every hundred yards. Construction trucks coming in and out of the area, with children on four-wheelers and such, may be using this as a cut-through, which was also a concern.

Clarence Lambe asked Mr. Clayton how they would handle replacing or repairing a septic field in a common area. Mr. Clayton responded that if a site did not have sufficient soil, then there has to be an off-site septic system. A pump is put on the lot, with a forced main going just outside the right-of-way and over to the common septic area, and each individual lot that needs an off-site septic system would be laid out separately for its initial and repair sites. It would be like an on-site initial repair system, but it would be located off-site. That area is surrounded by an easement detailed on the plat once it's approved by the health department.

WORK SESSION

MOTION: Clarence Lambe recommended that the Planning Board find that the request is consistent with the comprehensive plan.

SECOND: Tommy Hicks VOTE:

FOR: George Bryan, MelyndaDunigan, Jason Grubbs, Tommy Hicks, Clarence Lambe, Chris Leak, Mo McRae, Brenda Smith, Jack Steelman AGAINST: None EXCUSED: None

MOTION: Clarence Lambe recommended approval of the zoning petition. SECOND: Jack Steelman VOTE: FOR: George Bryan, MelyndaDunigan, Jason Grubbs, Tommy Hicks, Clarence Lambe, Chris Leak, Mo McRae, Brenda Smith, Jack Steelman AGAINST: None EXCUSED: None

Aaron King Director of Planning and Development Services

USES ALLOWED IN THE EXISTING AG ZONING DISTRICT Forsyth County Jurisdiction

USES ALLOWED WITH A PERMIT FROM THE ZONING OFFICER (Z)

Adult Day Care Home Agricultural Production, Crops Agricultural Production, Livestock Agricultural Tourism Animal Feeding Operation Child Day Care, Small Home Church or Religious Institution, Neighborhood Family Group Home A Fish Hatcherv Kennel, Outdoor Police or Fire Station **Recreation Facility**, Public Residential Building, Single Family Swimming Pool, Private Transmission Tower (see use-specific standards in UDO ClearCode)

<u>USES ALLOWED WITH REVIEW BY</u> <u>THE PLANNING BOARD (P)</u>

Cemetery Church or Religious Institution, Community Golf Course Landfill, Land Clearing/Inert Debris, 2 acres or less Library, Public Planned Residential Development School, Private School, Public Utilities

<u>USES ALLOWED WITH SPECIAL USE</u> <u>PERMIT FROM ZONING BOARD OF</u> <u>ADJUSTMENT (A)</u>

Borrow Site Campground Child Day Care, Large Home Dirt Storage Fishing, Fee Charged Habilitation Facility A Manufactured Home, Class A Manufactured Home, Class B Manufactured Home, Class C Nursing Care Institution Park and Shuttle Lot **Recreational Vehicle Park Riding Stable** Shooting Range, Outdoor Special Events Center Transmission Tower

<u>USES ALLOWED WITH SPECIAL USE</u> <u>PERMIT FROM ELECTED BODY (E)</u>

Access Easement, Private Off-Site⁵ Landfill, Land Clearing/Inert Debris, greater than 2 acres

⁵SUP not required if standards of Section 5.2.2A are met



F-1597 Lakeside (Special Use Rezoning & Preliminary Subdivision)

Bryce A. Stuart Municipal Building 100 East First Street, Suite 225 Winston-Salem, NC 27101 Fax: 336-748-3163



City of W-S Planning

Phone: 336-747-7065

Norris Clayton Hugh Creed Associates, Inc., PA 1306 W. Wendover Ave. Greensboro, NC 27408

Project Name: F-1597 Lakeside (Special Use Rezoning & Preliminary Subdivision) Jurisdiction: City of Winston-Salem ProjectID: 431229

Wednesday, September 16, 2020

The comments listed below reflect remaining issues that must be addressed before your request can proceed to the Planning Board. All outstanding issues included in this list must be satisfactorily addressed on the revised site plan and re-submitted back to Planning staff no later than 5:00pm on the Thursday two weeks before (14 days prior to) the Planning Board meeting.

on Control	
neral Issues	
16. Erosion Control Pla	an Needed
Matthew Osborne 336-747-7453 matthewo@cityofws.org	If the proposed project creates more than 10,000 sq. feet of land disturbance, an Erosion Control/Grading Permit will be required prior to the start of work. In order to obtain this permit you must submit a professionally designed Erosion and Sedimentation Control Plan along with an original signed/notarized Financial Responsibility/Ownership (FRO) form for review and approval. Please submit the plan through the electronic plan review portal at the following link: <u>https://winston-salem.idtplans.com/secure/</u>

City of Winston-Salem
Matthew Osborne
336-747-7453This project has portions in Forsyth and Guilford Counties. Will need to coordinate with Guilford County
Erosion Control program on which agency will be primarily responsible for reviewing the Erosion Control
plan and issuing the Grading/Erosion Control Permit for this project.matthewo@cityofws.org
9/8/20 3:10 PM9/8/20 3:10 PM

Fire/Life Safety County

01.03) Rezoning-Special Use District - 2

General Issues

18. Requirements	
Forsyth County Fire Department Anthony Stewart 336-703-2562 stewaraj@forsyth.cc 9/9/20 8:57 AM 01.03) Rezoning-	Need to see roadways, roadway widths, fire hydrant locations, entrances into the development, remoteness between same.
Special Use District - 2	

Inspections

<u>General Issues</u>

24. Zoning

Jeff Hunter 336-727-2626 jeffph@cityofws.org 9/14/20 4:15 PM 01.03) Rezoning-	-A grading plan will be required. -Label lot dimensions and square footages per UDO standards for the zoning district. -Label the mail kiosk location. -Any signage requires additional permits.
Special Use District - 2	

MapForsyth Addressing Team

General Issues

19. Addressing & Street Naming

Forsyth County Government Gloria Alford 3367032337 alfordgd@forsyth.cc 9/9/20 1:56 PM 01.03) Rezoning-	Road names approve are Rumbling Lake Ln, Water Branch Dr, Glistening Stream Ct, Winding Brook Dr, Bass Alcove Ct and Bentridge Forest Dr is extend.
Special Use District - 2	

NCDOT

General Issues

23. NCDOT Comments

NCDOT Division 9 Victoria Kildea 336-747-7900 vrkildea@ncdot.gov 9/14/20 11:08 AM 01.03) Rezoning-Special Use District - 2

- A subdivision review would be required if the interior roads in Forsyth County are slated to become state maintained. This review would be performed by the Division 9/District 2 Office.
- Driveway permit would be required through the NCDOT Division 7/District 2 Office. In addition, an encroachment agreement would be required for any utility ties within the right of way. Bobby Norris, PE is the District Engineer in Division 7.

Planning

<u>General Issues</u>

15. Historic Resources

City of Winston-Salem No comments Heather Bratland 336-727-8000 heatherb@cityofws.org 9/8/20 8:10 AM 01.03) Rezoning-Special Use District - 2

Lakeside Preliminary Site 2020-09-01.pdf [1 redline] (Page 2)

25. Text Box B

City of Winston-Salem All lots need dimensions and SF calculations. Bryan Wilson 336-747-7042 bryandw@cityofws.org 9/16/20 8:05 AM 01.03) Rezoning-

Special Use District - 2

Utilities

<u>General Issues</u>

14. General Comment

City of Winston-Salem WS/FC public utilities are not currently available for this site.

Charles Jones 336-727-8000 charlesj@cityofws.org 9/4/20 6:36 AM

01.03) Rezoning-Special Use District - 2

WSDOT

<u>General Issues</u>

22. General Comments

City of Winston-Salem	Curb and gutter and sidewalk on one side is required on all interior streets.
David Avalos	
336-727-8000	
davida@cityofws.org	
9/10/20 1:54 PM	
01.03) Rezoning-	
Special Use District - 2	

Tarra Jolly

Subject:

Mailing list for F-1597

From: Greg Garrett <braxtonreanddev@gmail.com>
Sent: Wednesday, September 30, 2020 6:03 PM
To: Gary Roberts <garyr@cityofws.org>
Cc: Beth A. Broom <bethb@cityofws.org>; Tarra Jolly <tarraj@cityofws.org>; Ronnie Parker Junior <ronnie@rsparkerhomes.com>; Ronnie Parker <ronniesr@rsparkerhomes.com>
Subject: [EXTERNAL] Re: Mailing list for F-1597

Good Afternoon! Thank you for sending your notification list. Over the past several weeks I have spent a lot of time out at the subject site and have had the opportunity to meet many of the neighbors to the proposed project. Normally, I would hold a neighborhood meeting to inform the neighbors and hear their concerns, but COVID has prevented me from conducting those meetings. Instead my outreach has consisted of the following:

1. Outdoor encounters on the nearby roads (Bentridge Forest Drive and Van Hoy Road) and word of mouth contact and passing along my information.

2. One on One Meetings with concerned neighbors.

3. Phone calls and or voicemails to every adjoining property owner that I did not have contact with in the previous two methods.

I feel that for the most part the neighborhood is accepting of the change that will take place with the proposed rezoning and future development and are comforted by the following: 1. Additional infrastructure to the area, specifically public water and high speed internet. 2. The proposed home values for the proposed project. And 3. Entrance on Happy Hill Road. There were a few concerns about lot sizes and traffic but generally the RS-40 seems to be readily accepted.

Please let me know if you have any questions or concerns about my outreach to the community. I believe it to be thorough and effective and would be surprised if there was much opposition to the rezoning after my efforts to be a good neighbor.

Sincerely,

Greg Garrett (336) 399-7197

On Wed, Sep 30, 2020 at 2:17 PM Gary Roberts <<u>garyr@cityofws.org</u>> wrote:

Beth or Tarra, Would you please send the mailing list to Greg at the address above? Thank you, Gary

City of Winston-Salem ONE TEAM Committed to Excellence All e-mails including attachments sent to and from this address are subject to being released to the media and the public in accordance with the North Carolina Public Records Law.

Tarra Jolly

Subject:

FW: Opposition to F-1597

From: CHRISTINE RYALS <<u>bluedevilduke@msn.com</u>> Sent: Wednesday, September 30, 2020 3:39 PM To: Gary Roberts <<u>garyr@cityofws.org</u>> Cc: CHRISTINE RYALS <<u>bluedevilduke@msn.com</u>> Subject: [EXTERNAL] Case F-1597

Dear Gary,

Thanks so much for taking the time to speak with us addressing some of the concerns we have with the proposed development.

There is always going to be change, it's inevitable. We are respectfully requesting additional thought be put into this project before a final approval is given.

I've taken the time to compose a single list of concerns from the neighbors as suggested for you to share with the committee. I will also share with Guilford County, Stokesdale and Greg Garrett. There are only 3 items on the list for consideration.

*Lot size – this is a rural area. By definition of rural, lot sizes are larger than in subdivisions. Look at the lot sizes of homes at the crossroads of Happy Hill, Benefit Church, Goodwill Church some of the roads closest to this location. We believe Forsyth County should not allow the additional reduction in any lot size as requested from 150' to 100'. Keep it as it is written to stay 150' min.

*Traffic – it appears more of the traffic will be using Van Hoy Road to BentRidge Forrest vs. Happy Hill.

- What additional steps are being put into place to accommodate this additional traffic? Consider 75 homes perhaps 2 drivers per home possibly?
- There is a working cattle farm on Van Hoy Road with horses, bulls, cows etc. This farm "Little Hats Ranch" does a lot of good work for disabled children. Many events are held at the farm, some of which will include horses walking in the streets. This farm was purchased and set up strictly because of the rural area location. Has been in place for many years. Is it possible to consider several speed bumps on Van Hoy to ensure safety for all? Posting a reduced speed limit will not guarantee slower traffic. If speed bumps are in place, this might direct more traffic to use the Happy Hill Road entrance.

*Water – the notice says "each" home will have their own well.

- Has there been any study to show how much water there is on this development site?
- Is there enough to satisfy all these homes?
- Are there varying pockets of water to try to guide each building site on which pocket they should drill to and use to avoid any well going dry? Example: some 475' deep others 625' deep
- What recourse do we have if our wells start to dry up?
 - We can't assume there will always be a solid supply of water. We don't know how many people will be in each home or their particular usage.
 - During drought times, the water pressure is less as it is now
 - Belews water level has drop several feet during a drought allowing us to walk around the lake "IN" the lake!

The neighbors are not against change or the subdivision. Two of the three concerns we have offered solutions for which is a win for both sides if given consideration by the committee for further exploration.

Please let me know if you have any questions.

Again, thank you for your time.

Christine Ryals 336-314-7248 (mobile)

"The Key to Your Future"

***This email and any files transmitted with it are confidential and intended solely for the use of the individual or entity

to whom they are addressed.?? If you have received this email in error please notify me immediately.?? This message may contain confidential information and is intended only for the individual named.?? If you are not the

named addressee you should not disseminate, distribute or copy this email.?? If you are not the intended recipient

you are notified that disclosing, copying, distributing or taking any action in reliance on the contents of this information is strictly prohibited.***

F1597(S) LEIGHT E M 5017 KNOB VIEW TRL WINSTON SALEM NC27104

F1597(N) FAGG VIVIAN 8756 VAN HOY RD KERNERSVILLE NC27284

F1597(N) NEEDHAM LINDA NICKS NEEDHAM SCOTT MILES PO BOX 4 PILOT MOUNTAIN NC27041

F1597(N) REYNOLDS JERRY D REYNOLDS JOANN ANN PO BOX 42 PLEASANT GARDEN NC27313

F1597(N) WAITE NELSON R WAITE BARBARA O 8784 VAN HOY RD KERNERSVILLE NC27284 F1597(N) DEVEREAUX AMY J DEVEREAUX MARK D 3800 FIRESTONE RD KERNERSVILLE NC27284

F1597(N) HALE JOY T 8787 VAN HOY RD KERNERSVILLE NC27284

F1597(N) NORMAN BILL F NORMAN LAURA A 8769 VAN HOY RD KERNERSVILLE NC27284

F1597(N) REYNOLDS WILLIAM DONAVON PO BOX 42 PLEASANT GARDEN NC27313 F1597(N) DUKE POWER CO 422 S CHURCH ST CHARLOTTE NC28202

F1597(N) MURRAY DOUGLAS C MURRAY MAUREEN DEMAREST 3505 GRAMERCY RD GREENSBORO NC27410

F1597(N) R&E PIERCE FAMILY LLC 3800 FIRESTONE RD KERNERSVILLE NC27284

F1597(N) RYALS CHRISTINE E 8788 VAN HOY RD KERNERSVILLE NC27284 F1597(N) DUKE POWER CO TAX DEPT-PB05B 422 S CHURCH ST CHARLOTTENC28242

F1597(N) MEYLOR, ADAM D 205 N CHERRY ST KERNERSVILLENC27284

F1597(N) MITCHELL, LESLIE R 1 PARK VISTA LN STE 210 WINSTON SALEMNC27101

F1597(N) SCHMID, LEEANNE MARIE;SCHMID, WILLIAM BRIAN 7512 BENTRIDGE FOREST DR KERNERSVILLENC27284

F1597(N) WESTALL, ROBERT T;WESTALL, MELISSA T 3308 MILL SPRING CT GREENSBORONC27410 F1597(N) LULA MAE MARTIN HEIRS PO BOX 37913 JACKSONVILLEFL32236

F1597(N) MITCHCO INC 1111 S MARASHALL ST UJIT 172 WINSTON SALEMNC27101

F1597(N) PENTZ, JOHN M;PENTZ, MARY 5698 WOLF RIDGE CT OAK RIDGENC27310

F1597(N) STAUFFER, AMANDA 7577 HAPPY HILL RD KERNERSVILLENC27284 F1597(N) MERCADO, PAULISHA YVETTE 5203 WEEPING CHERRY DR BROWNS SUMMITNC27214

F1597(N) MITCHELL, LESLIE R 7024 SMOKERISE LN KERNERSVILLENC27284

F1597(N) SAVOY, SAMUEL DAVID;SAVOY, STEPHANIE PALMISANO 7513 BENTRIDGE FOREST DR KERNERSVILLENC27284

F1597(N) WATKINS, DARRELL L;MOORE, DEBRA J 7575 HAPPY HILL RD KERNERSVILLENC27284

(For publication in the WS Journal Legal Section on November 20 & 27, 2020)

NOTICE OF PUBLIC HEARING

NOTICE is hereby given that the Board of Commissioners will hold a public hearing on Thursday, December 3, 2020. The public hearing will be conducted remotely, as allowed by the Board's Remote Participation Policy during this state of emergency.

1. Public Hearing on zoning petition of E.M. Leight Heirs from AG to RS40-S (Residential Building, Single Family and Planned Residential Development): property is located on the east side of Belews Lake and north of Van Hoy Road; property consists of \pm 97.01 acres and is a portion of PIN 6990-30-1268 as shown on the Forsyth County Tax maps and on a site plan on file in the office of the City-County Planning Board (Zoning Docket F-1597)

There will be no meeting place where members of the public can be physically present. The Meeting will be broadcast live at 2:00 p.m. on local cable channel WSTV 13-The Government Channel, <u>http://winston-salem.granicus.com/MediaPlayer.php?publish_id=29</u> and <u>https://vimeo.com/forsythcountync</u>.

All persons interested in the proposed amendments are invited by the Board of Commissioners to present their views. If you wish to submit a written comment, please email to sloopam@forsyth.cc by Friday, December 4, 2020.

FORSYTH COUNTY BOARD OF COMMISSIONERS Ashleigh M. Sloop, Clerk to the Board